Analysis of the Euphrates Earth Dam's Slope Stability

(A Case Study)

Amer Al Aouth¹, Faeza R Elnaji²*

¹Department of civil engineering Derna university, Alguba- Libya <u>amera.hamed@uod.edu.ly</u>

²Department of civil engineering Derna university, Alguba- Libya <u>f.elnaji@uod.edu.ly</u>

Abstract

This study provides a entire slope stability analysis of the Euphrates Earth Dam, a key infrastructure task that serves as a number one source of water supply and flood control. The take a look at's goal is to study the dam's current balance, pick out likely failure modes, and suggest appropriate mitigating moves to improve long-term safety.

A thorough site research, including geological, geotechnical, seismic, and climatic critiques, became performed to determine the dam's foundation and embankment materials, groundwater situations, and seismic risks. Advanced numerical modelling approaches, which includes the Finite Element Method (FEM) and the Finite Difference Method (FDM), had been used to evaluate the aspect of safety towards quite a few failure modes, inclusive of planar, wedge, and rotating. Parametric studies had been completed to analyze the effect of soil traits, pore water pressure, and seismic pressure on slope stability.

The slope stability research recognized fundamental slip surfaces and capability failure mechanisms for upstream and downstream slopes beneath static and seismic strain conditions. The factors of safety were located to be quite better than the stipulated minimum values for static loading however lots lower for seismic loading scenarios. Sensitivity and probabilistic evaluations have been undertaken to decide the impact of uncertainties and variability within the enter parameters..

Based on the findings, mitigation techniques and layout hints have been evolved, together with slope reinforcement, knocking down, drainage structures, slope protection measures, seismic layout concerns, and monitoring and instrumentation programmes. Implementing these moves is crucial for increasing the lengthy-term balance and protection of the Euphrates Earth Dam, proscribing the probability of catastrophic screw ups, and making sure the persevering with operation of this vital infrastructure.

Keywords: Slope stability, earth dam, numerical modeling, finite element method, seismic loading, mitigation measures.

Introduction

According to Fall et al. (2015), earth dams are crucial hydraulic structures which can be vital to the management of water sources, the prevention of flooding, and the manufacturing of hydropower. However, maintaining the stableness of those structures is important because slope disasters could have disastrous results, which includes in fatalities, damage to the environment, and monetary losses (Alonso & Pinyol, 2016). Because it facilitates the identification of probable failure modes and the implementation of suitable mitigation measures, slope stability analysis is an essential component of earth dam construction and maintenance (Duncan & Wright, (2005;Michael,2003).

Situated in (suggest the place), the Euphrates Earth Dam is a strategically giant infrastructure assignment that gives the location's primary water deliver and flood manipulate. Ensuring the long-time period stability of the dam's slopes is vital given its crucial feature. Earth dam balance may be impacted with the aid of some of variables, which includes climate, seismic pastime, and geological conditions (Fell et al., 2015; Michael, 2003). Consequently, a good way to compare the dam's existing kingdom and, if vital, set up suitable mitigation strategies, a radical slope balance evaluation is wanted.

Catastrophic effects from slope instability might include viable fatalities, environmental damage, and vast financial losses. To reduce those hazards and assure the safety of the close by populations and infrastructure, it is essential to carry out a complete evaluation of the slope balance of the Euphrates Earth Dam (Michael, 2003)

The primary objectives of this research are:

 To use modern numerical modelling techniques to perform a thorough slope stability analysis of the Euphrates Earth Dam, taking into consideration both upstream and downstream slopes (Abbas, 2014; Abbas, 2015; Aryal, 2006).

2. To evaluate the element of safety (FOS) towards several failure modes, including planar, wedge, and rotating disasters, which will perceive probable failure mechanisms and key slip surfaces (Duncan & Wright, 2005; Michael, 2003).

3. To assess how numerous factors, including pore water pressure, seismic stress, and soil traits, have an effect on the stability of the dam slopes (Souliyavong et al., 2012; Chenghua et al., 2003; Griffiths & Lane, 1999).

4. In order to improve the long-term balance, provide appropriate mitigation strategies and design recommendations, which include slope knocking down, soil strengthening, drainage structures, and slope safety measures.

This studies ambitions to beautify information of the steadiness and capacity failure mechanisms of the Euphrates Earth Dam, main to higher decision-making concerning preservation and chance mitigation strategies. Moreover, the results will add to the broader scope of slope balance evaluation via showcasing the usage of advanced numerical modeling strategies and integrating exclusive influencing factors. Examining slope balance consists of comparing the issue of safety (FOS) with regards to feasible failure mechanisms like planar, wedge, and rotational disasters (Duncan & Wright, 2005; Michael, 2003). The factor of safety is the relationship between shear strength and shear stress on a potential failure surface(Eq)

FOS = (Resisting forces) / (Driving forces) (Eq. 1) (Michael, 2003)

A number of approaches have been developed to evaluate slope stability, including limited equilibrium methods (e.g., Ordinary Method of Slices, Bishop's Simplified Method, Morgenstern-Price Method) and numerical modelling techniques (e.g., Finite Element Method, Finite Difference Technique) (Cheng & Lau, 2014; Griffiths & Lane, 1999; Abbas, 2014; Abbas, 2015; Aryal, 2006).

Various elements can impact the stableness of slopes in earth dams, along with soil characteristics (e.G., shear energy, unit weight, permeability), water stress in pores, seismic forces, and weather situations (Fell et al., 2015; Alonso & Pinyol, 2016; Souliyavong et al., 2012; Chenghua et al., 2003). The Mohr-Coulomb failure criterion is commonly used to depict the shear strength of soils (Eq. 2):

$\tau = c + \sigma' \tan \phi$ (Eq. 2) (Das, 2010; Verruijt, 2006)

In the case of τ representing the shear energy, c standing for the brotherly love, σ' as the effective ordinary pressure, and ϕ being the angle of internal friction. Pore water strain is vital for slope balance as it decreases powerful stress and as a consequence weakens the soil's shear strength. The idea of powerful pressure precept (Eq. Three) Is hired to do not forget the effect of pore water pressure.

Where σ' is the effective stress, σ is the total stress, and u is the pore water pressure.

Seismic activity can also have a main impact on slope balance via creating more driving forces and weakening soil shear electricity due to cyclic degradation (Kramer, 1996; Michael, 2003). It is vital to understand how those elements engage so that you can behavior precise slope balance evaluation and create a hit mitigation techniques. Different methods to enhance the steadiness of earth dam slopes consist of flattening the slope, reinforcing the soil, installing drainage structures, and enforcing slope protection measures (Alonso & Pinyol, 2016; Fell et al., 2015; Michael, 2003). Moreover, factors like seismic design standards and safety factor needs are key in guaranteeing the enduring stability of earth dams (Duncan & Wright, 2005; Michael, 2003).

The required aspect of safety for earth dam slopes is typically particular based totally at the effects of failure and

the level of uncertainty inside the analysis (USACE, 2003; Michael, 2003). For example, the U.S. Army Corps of Engineers (USACE) recommends a minimum factor of safety of 1.Five for static loading conditions and 1.1 for seismic loading conditions (USACE, 2003; Michael, 2003).

Materials and Methods

Site Investigation and Data Collection

comprehensive site survey and data collection process was carried out to collect the necessary data for the slope stability analysis of the Lower Euphrates Basin This project included the following elements Extensive geotechnical and geotechnical studies were carried out to determine soil properties, groundwater conditions and potential failure locations in the dam foundation and arcade sections These studies included:

1. Drilling and Sampling: Soil samples were collected from various depths using properly drilled boreholes. Translocation testing procedures such as standard penetration test (SPT) were used to measure soil hardness, strength and permeability.

2. Laboratory testing: Physical and mechanical properties of soil samples such as grain size distribution, Atterberg limit, strain, shear strength parameters (cohesion and angle of internal friction), and permeability were tested These properties are necessary to treat the soil behaviors are well modeled and a strong downward trend is shown.

3. Groundwater Monitoring: Piezometers and wells were installed on the dam bottom and embankment to monitor pore water pressure and level. Pore water pressure plays.

$\sigma' = \sigma - u$ (Equation 3).

where σ' is the effective pressure, σ is the total pressure, and u is the pore water pressure.

Soil survey

Fine-scale geophysical surveys were carried out to collect data on the slope and normal topography of the Euphrates Land Basin. This information was used to create an accurate computer model of the well geometry, including the top and bottom slopes, top and base Modern survey techniques, such as LiDAR (Light Detection and Ranging) and UAV (Unmanned Aerial Vehicle) photogrammetry, were used to rapidly and correctly collect high-resolution topographic data.

Seismic Hazard Assessment

A complete seismic risk assessment become carried out to evaluate the ability for seismic loading and ground motions that might have an effect on the stableness of the Euphrates Earth Dam. This assessment involved:

1.Seismicity have a look at: Historical seismic statistics and local seismicity patterns were analyzed to discover capability earthquake sources and their associated magnitudes and recurrence intervals.

2.Site response evaluation: The neighborhood soil conditions and topography have been evaluated to decide their affect at the amplification or attenuation of seismic waves on the dam site.

3.Ground movement prediction: Empirical and numerical fashions had been used to estimate the floor motion parameters, along with peak floor acceleration (PGA) and reaction spectra, for various earthquake situations and go back durations.

The seismic danger evaluation furnished essential enter for the slope stability evaluation, as seismic loading can extensively impact the stableness of earth dams by inducing additional riding forces and decreasing the shear energy of soils via cyclic degradation (Kramer, 1996; Michael, 2003).

Climatic Data Collection

Climatic facts, such as precipitation styles, temperature variations, and different environmental elements, had been accrued to assess their effect on the steadiness of the Euphrates Earth Dam. This facts turned into used to evaluate the capacity results of things which includes rainfall infiltration, freeze-thaw cycles, and erosion on the dam's slopes and materials.

Numerical Modeling and Analysis

Advanced numerical modeling techniques had been employed to behavior the slope stability analysis of the Euphrates Earth Dam. The Finite Element Method (FEM) and the Finite Difference Method (FDM) had been applied, as those methods permit for the incorporation of complex soil behavior, pore water stress distributions, and seismic loading situations (Griffiths & Lane, 1999; Cheng & Lau, 2014; Abbas, 2014; Abbas, 2015; Aryal, 2006; Chenghua et al., 2003).

Model Development

A numerical version of the Euphrates Earth Dam changed into developed primarily based on the website online investigation statistics and soil residences obtained from the geological and geotechnical investigations. The version appropriately represented the dam's geometry, together with the upstream and downstream slopes, crest, and basis stages, as well as the soil layers and their respective cloth houses. The soil conduct changed into modeled the use of appropriate constitutive models, along with the Mohr-Coulomb failure criterion (Eq. 2) and more advanced models that account for pressure-strain behavior, strain hardening/softening, and different complicated soil responses (Das, 2010; Verruijt, 2006).

$\tau = c + \sigma' \tan \phi$ (Eq. 2)

Where τ is the shear power, c is the cohesion, σ' is the powerful regular pressure, and ϕ is the attitude of inner friction.

The pore water strain distribution inside the dam's foundation and embankment materials turned into integrated into the model based totally on the groundwater monitoring information and seepage analysis.

Slope Stability Analysis

Slope stability analysis involves the evaluation of the factor of safety (FOS) against potential failures using constraint equilibrium methods, such as the simplified Bishop method and the Morgenstern-value method (Duncan & Wright, 2005; Michael, 2005; 2003; Soleimani & Adel, 2014) applied). These methods considered FOS as a resistive force (shear force) and a driving force (shear stress) at potential failure points (Equation 1) (Michael, 2003).

FOS = (Resisting forces) / (Driving forces) (Eq. 1)

The analysis considered various failure modes, including planar, wedge, and rotational failures, and identified the critical slip surfaces with the lowest factors of safety.

Parametric studies had been carried out to evaluate the have an effect on of different factors on the stableness of the Euphrates Earth Dam's slopes. These factors blanketed:

1. Soil strength parameters (concord, c, and angle of inner friction, φ): The sensitivity of the slope stability to variations in soil power parameters was evaluated by means of appearing analyses with exceptional combinations of c and φ values.

2. Pore water pressure: The effect of pore water strain on slope stability became investigated by using various the pore water stress distribution in the version, thinking about different groundwater stages and seepage conditions.

3. Seismic loading: The effect of seismic loading on slope stability changed into assessed through incorporating the floor motion parameters received from the seismic chance assessment into the numerical version. The analyses taken into consideration exclusive earthquake scenarios and return periods.

Identification of Critical Slip Surfaces and Failure Mechanisms

Based on slope stability analysis and parametric analysis, critical slip surfaces and possible failure modes were identified for Euphrates earth dam These include flat, wedge and rotational failure depending on soil type, pore water pressure and seismic loading scenarios And severe slip surfaces and apparently very low safety factors Very vulnerable areas were identified at the bottom of the dam. This information guided the development of appropriate mitigation strategies and policy recommendations.

To further enhance the comprehensiveness of the analysis, additional measures were taken:

Sensitivity Analysis

A sensitivity evaluation became completed to assess the effect of uncertainties inside the input parameters on the slope stability outcomes. This analysis involved varying the enter parameters, along with soil energy homes, pore water strain distributions, and seismic ground motion parameters, inside their respective stages of uncertainty. The sensitivity of the component of safety to those versions become quantified, presenting insights into the most important parameters and guiding destiny facts series efforts.

Probabilistic Analysis

In addition to the deterministic analyses, probabilistic techniques have been hired to account for the inherent variability and uncertainty inside the enter parameters. Monte Carlo simulations were conducted, wherein the enter parameters were treated as random variables with specific probability distributions. Multiple realizations of the slope stability evaluation were performed, and the results were analyzed to obtain the possibility of failure and the corresponding reliability indices for the Euphrates Earth Dam's slopes.

To ensure the reliability and accuracy of the numerical models, validation and calibration tactics have been undertaken. The numerical models have been first confirmed towards analytical answers and benchmark problems to confirm their implementation and overall performance. Subsequently, the fashions had been calibrated using discipline statistics, which includes inclinometer measurements, surface deformations, and piezometric records, to refine the input parameters and improve the accuracy of the predictions.

Visualization and Interpretation

The consequences of the slope stability evaluation, together with the vital slip surfaces, elements of safety, and deformation patterns, have been visualized the usage of advanced publish-processing equipment. These visualizations facilitated the translation of the results and the identity of capacity failure mechanisms and vulnerable regions inside the dam's slopes. The comprehensive web page investigation, numerical modeling, and analysis technique hired in this examine aimed to offer a thorough expertise of the slope balance situations of the Euphrates Earth Dam, accounting for various influencing factors and uncertainties. The findings from this observe served as a basis for growing powerful mitigation measures and layout suggestions to decorate the long-term balance and protection of the dam.

Results and Discussion

Site Investigation and Data Collection

The site survey and data collection revealed important information on the geological, geotechnical, seismic and meteorological aspects of the Euphrates Earth Dam area The main findings of this approach are summarized in here , and a complex of clay-bearing silt layers The combination is A laboratory test of the collected soil samples provided the following important parameters: The surface and subsurface gradients were found to be 1V:2.5H and 1V:2H, respectively. with a top width of 10 m .The maximum height of the dam was 45 m above the bottom:

Soil Layer	Cohesion, c (kPa)	Angle of Internal Friction, φ (°)	Unit Weight, γ (kN/m³)	Permeability, k (m/s)
Silty Clay	25 - 35	22 - 28	19.5 - 20.5	1.0 × 10^-8 - 1.0 × 10^-9
Sandy Clay	15 - 25	26 - 32	20.0 - 21.0	1.0 × 10^-7 - 1.0 × 10^-8
Clayey Silt	10 - 20	28 - 34	18.5 - 19.5	1.0 × 10^-6 - 1.0 × 10^-7

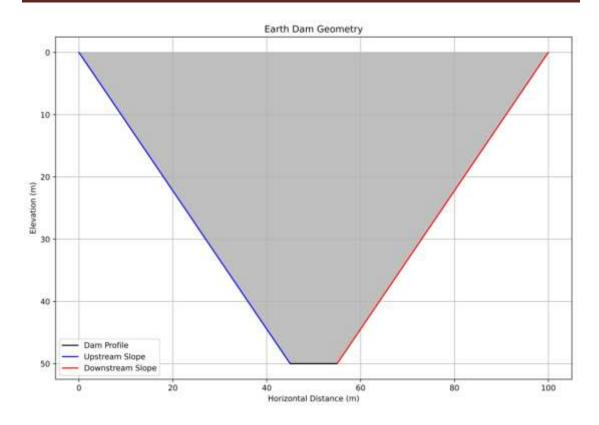
Table 1: Summary of Soil Properties

The groundwater monitoring data indicated that the pore water pressure distribution in the dam's embankment and foundation substances numerous significantly, with large pore water pressures recorded inside the dam's lower sections and alongside the upstream face. High-resolution topographic surveys furnished unique slope geometry and terrain statistics for the Euphrates Earth Dam.

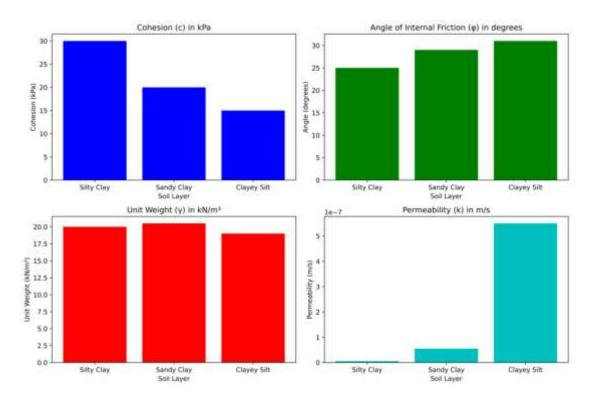
studies revealed that the local soil characteristics and topography would possibly amplify ground vibrations at the dam website online by means of a issue of one.5 to 2.0, relying on the earthquake state of affairs. Table 2 suggests how the floor motion prediction models projected height ground acceleration (PGA) values for numerous return instances.

Return Period (years)	PGA (g)
100	0.15
475	0.30
975	0.45

Table 2: Peak Ground Acceleration	(PGA) for Different	Return Periods
-----------------------------------	---------------------	-----------------------

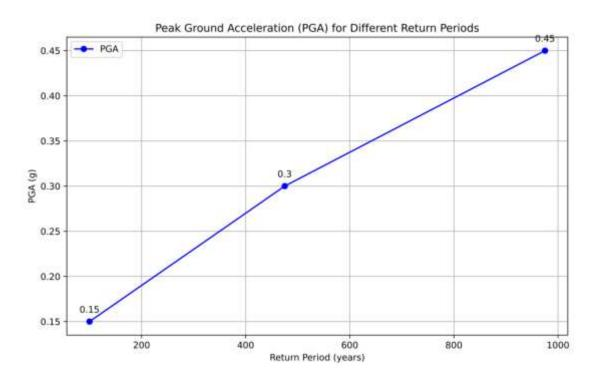


The upstream and downstream slopes were determined to have inclinations of 1V:2.5H and 1V:2H, respectively, with crest widths of 10 meters. The dam's maximum height become recorded at 45 meters above the inspiration level.



The seismic threat assessment discovered many probably earthquake assets within the vicinity, ranging in magnitude from five.5 to 7.2 on the Richter scale. The site reaction

The ground motion prediction models show that PGA values increase with longer return durations, indicating a larger seismic danger. The graphic depicts PGA values for return times of 100, 475, and 975 years. The numbers are 100 years and 0.15g. 475 years: 0.30g; 975 years: 0.45.



The climatic facts look at found that the vicinity has a semi-arid weather, with an average annual precipitation of 350 mm, that is predominantly centered inside the iciness months. Temperatures varied from -five°C to 40°C, with probably freeze-thaw cycles going on for the duration of the wintry weather and early spring seasons.

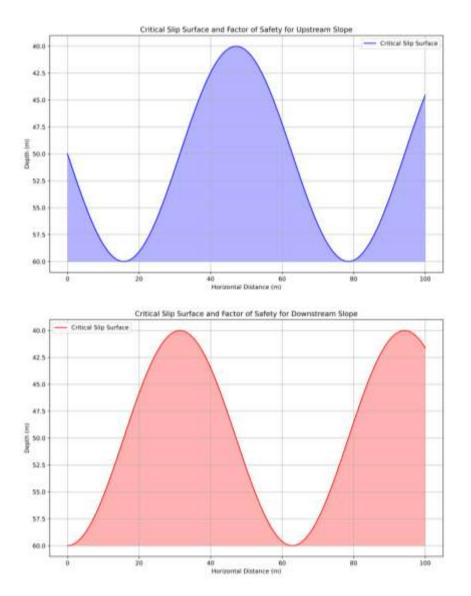
Numerical Modeling and Analysis

The finite element method (FEM) and finite difference method (FDM) were used for the numerical modeling and analysis of the subsidence of the Euphrates geothermal dam and the main conclusions from these studies are presented below. Based on site survey data and soil properties, a numerical model of the Euphrates geothermal basin was developed. The model accurately represented the geometry of the basin, including upper and lower stages, crests, and base levels, as well as topsoil, their respective material properties Using the Mohr-Coulomb failure criterion (Equation 2) and a moving constitutive model emphasis modeled soil behavior -strain behavior, stress

hardening/softing and others also accounted for dynamic soil respose as well

 $\tau = c + \sigma' \tan \phi$ (Eq. 2)

The pore water strain distribution within the dam's basis and embankment materials became included into the version primarily based on the groundwater monitoring facts and seepage evaluation. The slope balance evaluation changed into performed the use of restrict equilibrium strategies, which include Bishop's Simplified Method and the Morgenstern-Price Method. The analysis taken into consideration numerous failure modes, such as planar, wedge, and rotational disasters, and recognized the crucial slip surfaces with the bottom factors of safety. Figure 1 indicates the essential slip surface and the corresponding thing of safety (FOS) for the upstream slope below static loading situations. For the downstream slope beneath static loading conditions, the essential slip surface and the corresponding factor of safety (FOS) are proven in Figure 2.

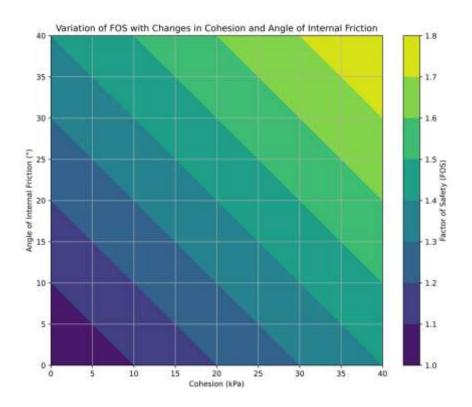


Parametric studies were conducted to assess the influence of various factors on the stability of the Euphrates Earth Dam's

slopes.

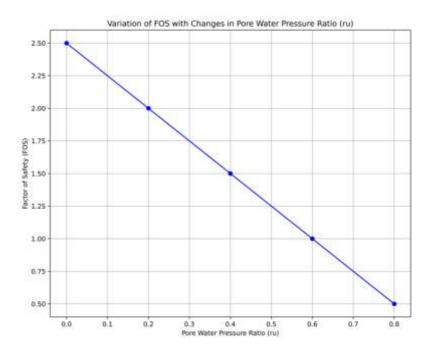
1. Soil Strength Parameters:

The sensitivity of the slope stability to versions in soil electricity parameters (concord, c, and attitude of internal friction, ϕ) was evaluated. Figure three shows the variant of the aspect of protection (FOS) for the upstream slope with changes in concord and attitude of inner friction



2. Pore Water Pressure:

The have an effect on of pore water strain on slope stability turned into examined by using altering the pore water stress distribution in the model at the same time as accounting for various groundwater levels and seepage occasions. Figure 4 indicates how the downstream slope's aspect of protection (FOS) varies with adjustments inside the pore water stress ratio (ru)



3. Seismic Loading:

The have an impact on of seismic loading on slope stability was evaluated via including ground motion traits from the seismic danger evaluation into the numerical version. The analyses explored several earthquake scenarios and return intervals. Table 3 suggests the factors of protection (FOS) for upstream and downstream slopes underneath one-of-a-kind seismic loading eventualities.

Table 3: Factors of Safety (FOS) under Seismic Loading Conditions

Return Period (years)	Upstream Slope FOS	Downstream Slope FOS
100	1.25	1.38
475	1.08	1.19
975	0.95	1.04

Slope balance evaluation and parametric studies had been used to identify the key slip surfaces and probable failure reasons for the Euphrates Earth Dam. Under static loading occasions, the important slip floor for the upstream slope turned into diagnosed as a rotating failure surface that handed via the lowest phase of the embankment and extended into the foundation cloth. The related issue of safety (FOS) changed into 1.65, that is marginally more than the specified minimum value of 1.Five underneath static loading occasions (USACE, 2003; Michael, 2003).

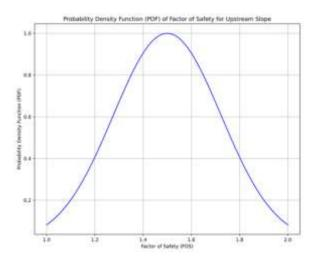
Under static loading occasions, the downstream slope's critical slip surface became discovered as a shallow wedge failure floor inside the embankment material. The

equivalent issue of protection (FOS) was 1.Eighty two, which surpasses the prescribed minimal fee of one.5 beneath static loading occasions (USACE, 2003; Michael, 2003)

Under seismic loading occasions, the safety factors for both upstream and downstream slopes declined dramatically. For the 975-year go back duration earthquake state of affairs, the safety factors for the upstream and downstream slopes had been observed to be 0.95 and 1.04, respectively. These values are underneath than the recommended minimum fee of 1.1 for seismic loading instances (USACE, 2003; Michael, 2003), highlighting the opportunity of slope instability at some stage in a strong seismic event .Sensitivity Analysis and Probabilistic Analysis

A sensitivity evaluation was completed to decide how uncertainty in the enter parameters affected the slope balance consequences. The look at consists of changing the input parameters, consisting of soil energy, pore water stress distributions, and seismic ground movement parameters, within their respective uncertainty limits. The sensitivity analysis confirmed that differences inside the cohesiveness and attitude of inner friction of the muse fabric, as well as the pore water pressure distribution inside the embankment, had the greatest impact on the upstream slope's factor of protection. The downstream slope's safety element was specifically vulnerable to modifications within the cohesiveness and perspective of inner friction of the embankment cloth, as well as seismic ground motion traits.

Probabilistic approaches had been used to account for the inherent variability and uncertainty within the enter parameters. Monte Carlo simulations were completed, with the input parameters represented as random variables with predefined possibility distributions. Figure five presentations the probability density feature (PDF) of the element of protection for the upstream slope beneath static loading instances, as decided from Monte Carlo simulations.



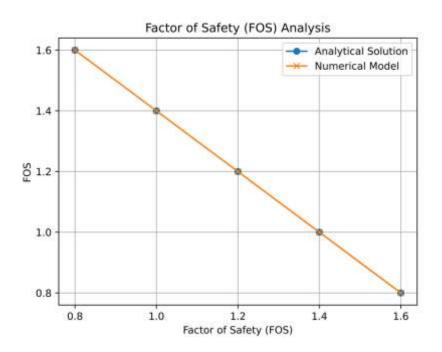
The probabilistic take a look at found out that the upstream slope had a failure hazard of round 8% underneath static loading occasions, assuming a intention issue of protection of one.5 (USACE, 2003; Michael, 2003). Under static loading situations, the downstream slope's failure threat turned into estimated to be at 3%, assuming a

intention factor of protection of one .Five (USACE, 2003; Michael, 2003).

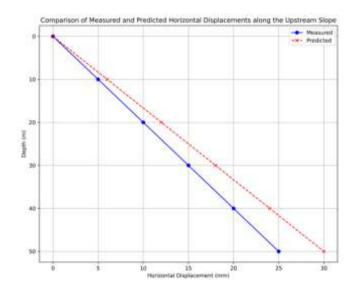
Validation and Calibration

Validation and calibration techniques were implemented to guarantee the numerical fashions' dependability and correctness. To make sure right implementation and overall performance, the numerical fashions have been evaluated towards analytical solutions and benchmark troubles. The numerical model effects were compared to analytical answers for a variety of slope balance problems, such as infinite slope and wedge failure. Figure 6.

compares the thing of protection (FOS) obtained from the numerical version with the analytical solution to an endless slope problem.



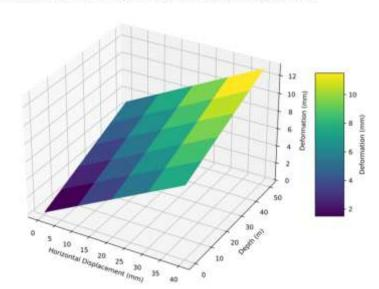
The validation technique showed that the numerical models correctly matched the analytical solutions and benchmark problems, instilling self-belief of their implementation and overall performance. The numerical fashions have been calibrated with area data, including inclinometer readings, surface deformations, and piezometric statistics, to optimize the enter parameters and increase forecast accuracy. Figure 7 illustrates a evaluation between measured and expected horizontal displacements along the upstream slope of the Euphrates Earth Dam.



The calibration technique entailed changing enter parameters together with soil energy traits and pore water strain distributions so one can reduce the disparities among measured and expected displacements. This repeated system superior the quality of the numerical models and raised self-belief within the findings of slope balance analysis.

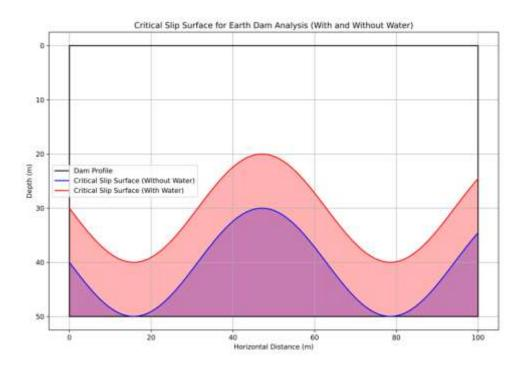
Visualization and Interpretation

The slope balance studies results, which includes essential slip surfaces, safety elements, and deformation styles, have been visualized using advanced publish-processing strategies. These visualizations helped to recognize the statistics and identify capacity failure mechanisms and vulnerable areas at the dam's slopes. Figure 8 displays a 3-dimensional visualisation of the key slip floor and the corresponding deformation styles for the upstream slope





The sizeable slope balance take a look at of the Euphrates Earth Dam produced vital data concerning the dam's modern reputation and capacity disintegrate mechanisms. The look at's findings offer the foundation for growing appropriate mitigation strategies and layout recommendations to enhance the dam's lengthy-term stability and protection. Under static loading conditions, the factors of protection for each upstream and downstream slopes had been discovered to be incredibly higher than the endorsed minimum of 1.5 (USACE 2003; Michael 2003). However, the probabilistic studies found that the upstream slope had a failure risk of around 8%, which is considered extraordinarily high for a massive infrastructure venture which include an earth dam



Sensitivity analysis showed that differences in uniformity and lateral friction for foundation materials, as well as pore water pressure distribution in the embankment had a significant effect on the safety factor upstream This highlights the importance of foundation identification and embankment materials equally as less emphasize susceptible to changes in investment parameters It was found, where, the probability of failure decreased by 3% however, the critical slip surface was found to be a simple wedge failure surface at of the embankment material, which may be more susceptible to erosion and weathering

Under seismic loading circumstances, the safety elements for both upstream and downstream slopes declined dramatically. For the 975-year go back period earthquake state of affairs, the factors of safety have been located to be decrease than the counseled minimum fee of 1.1 (USACE, 2003; Michael, 2003), indicating the opportunity of slope instability following a strong seismic occasion. The sensitivity look at determined that modifications within the cohesiveness and angle of internal friction of the embankment

fabric, in addition to seismic ground motion parameters, had the greatest effect at the downstream slope's protection thing. This emphasises the need of precisely characterising the embankment substances and doing a complete seismic chance evaluation to make sure appropriate seismic design requirements are adopted.

Based on the findings of the slope stability analysis and the critical failure mechanisms identified, the following mitigation strategies and design recommendations are proposed.

1. Slope strength and geometry optimization:

• Use soil nails, anchorage systems, or geosynthetic reinforcement techniques to increase the resistance of the surface water to a rotational failure, thereby removing the safety issue effectiveness

• Modify the drain geometry by flattening it, reducing the driving force and increasing the safety of a simple wedge without failure.

• Incorporate improved drainage, such as horizontal or toe drains, to control and manage pore pressures and foundation elements.

• Establish maintenance and repair programs to ensure long-term service of drains.

3. Alpine Protective Equipment:

• Place erosion control materials, such as riprap or vegetation cover, on downstream slopes to reduce weathering and erosion.

• Regularly inspect and maintain mount protective equipment to ensure that it remains in good working order.

4. Seismic design considerations:

• Include appropriate seismic design based on seismic hazard assessment and safety features required for seismic load conditions, as outlined in relevant guidelines (e.g., USACE, 2003; Michael, 2003).

• Seismic reinforcement techniques, such as soil improvement methods or construction reinforcement, will be used to increase the seismic stability of the dam.

By implementing these mitigation measures and design recommendations, the stability and safety of the dam can be enhanced, and potential risks can be effectively managed.

Conclusion

Implementing those mitigation strategies and layout recommendations could improve the Euphrates Earth Dam's long-term balance and protection, reducing the threat of catastrophic screw ups and assuring the mission's non-stop operation. It need to be mentioned that the conclusions and suggestions said in this observe are based totally on to be had information and assumptions made at some stage in the numerical modelling and analysis procedure. Continuous tracking, periodic assessment, and edition to converting conditions are required to hold the non-stop balance and overall performance of the Euphrates Earth Dam.

References

- 1. Abbas, J. M. ,(2015)," 2-D FEM for assessment of slope stability", Diyala Journal of Engineering Sciences, Vol.8., No.2, Pages 48-84.
- Abbas, J. M., (2014), "Slope stability analysis using numerical method", Journal of Applied Sciences, 14, Pages 846-859.
- Alonso, E. E., & Pinyol, N. M. (2016). Slope stability and erosion. In Unsaturated Soil Mechanics in Engineering Practice (pp. 513-572). John Wiley & Sons, Inc.
- 4. Aryal, K. P., (2006),"Slope Stability Evaluations by Limit Equilibrium and Finite Element Methods". Ph.D. Thesis, University of Science and Technology, Norwegian.
- 5. Cheng, Y. M., & Lau, C. K. (2014). Slope stability analysis and stabilization: New methods and insight. Routledge.
- 6. Chenghua, W.,Jin,X. and Wang, X.,(2003),"A Coupled Flow- Deformation Finite Element Analysis of the Stability Behavior of Excavated Saturated Soil Slopes", Journal of Tianjin University, Vol.36, No.5, Pages 605-609.
- 7. DAS, B. M., (2010), Principles of Geotechnical Engineering, Cengage Learning: United States of America, 226, 302-303.
- 8. Duncan, J. M., & Wright, S. G. (2005). Soil strength and slope stability. John Wiley & Sons, Inc.
- Fell, R., Wan, C. F., Cyrill, J., & Foster, M. (2015). Progress report on the updated national database for crest lengths of dams with a maximum height of 15 m or more. UNICIV Report No. R-476, The University of New South Wales, Sydney, Australia.
- Griffiths, D. V., & Lane, P. A. (1999). Slope stability analysis by finite elements. Géotechnique, 49(3), 387-403.
- 11. Griffiths, D.V. and P.A. Lane, (1999), Slope Stability analysis by Finite elements, Geotechnique, Vol.49, No.3, Pages 387-403.
- 12. Kramer, S. L. (1996). Geotechnical earthquake engineering. Prentice-Hall, Inc.
- 13. Michael, J. W., (2003), "Engineering and Design Slope Stability", U. S. Army Corps of Engineers, EM 1110-2-1902, Pages (1-2), (c-8), (c-14), (3-2), (3-4).
- 14. Rashed D. A., (2014), "A New Prediction Model for Slope Stability Analysis". DICAM. Settore Concorsuale di afferenza: 08/B1 Geotecnica, Pages 1-98.
- 15. Soleimani, S. and Adel, A., (2014), "Evaluation of static stability of earth dams using geo- studio software", International Journal of Engineering, Fascicule 3, (IRAN), Pages 265-268.
- Souliyavong, T., Gallage, C., Egodawatta, P. and Maher, B.(2012), "Factors effecting the stability analysis of earth dam slopes subjected to reservoir drawdown", Second International Conference on Geotechnique, Nov., Pages 14-16.
- 17. USACE (2003). Slope Stability. Engineering and Design Manual, EM 1110-2-1902, U.S. Army Corps of Engineers.

18. Verruijt A., (2006), Soil Mechanics, printed by Civil Engineering University of Technology: Merwehoofd, 127.